# **GLOBE Best Practices**

Jeffrey R. Bouwman GLOBE El Nino Field Campaign Wednesday, September 21, 2016 8:00 p.m. (EST)



DEARBORN COLLEGE OF EDUCATION, HEALTH, & HUMAN SERVICES



### Jeffrey R. Bouwman

6th & 7th Grade Science Teacher Shumate Middle School Gibraltar School District

#### **Adjunct Professor**

Science Education & Educational Technology University of Michigan - Dearborn



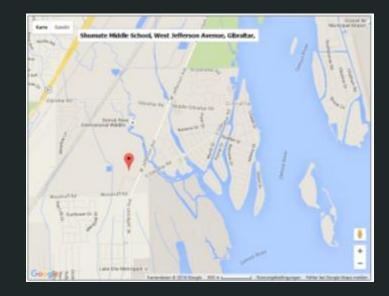




## What's New at SMS?

- WeatherSTEM
- Google Chromebooks
- More Rain Gauges
- Naturebytes (Nature Cameras)





This year we are going to measure soil moisture, soil and surface temperature, precipitation, clouds, and current temperature.

### **Gibrlatar School District WeatherSTEM**

• Check out our WeatherSTEM! Thank you Dr. Butler & YLACES!

Website - wayne.weatherstem.com/gibraltar

Facebook – Gibraltar School District Weatherstem

Twitter - @GibraltarWX

- We are going to use our WeatherSTEM station (Davis Instruments) to push atmosphere data to GLOBE.
- Monitor and discuss real world data collected by our weather station. The Gibraltar community can use WeatherSTEM too!
- Compare WeatherSTEM measurements with our student collected GLOBE measurements.
- Get a time lapse view of the sky from the day before.







WEATHERSTEM UNITS ~

#### Gibraltar School District: conditions at 10:28 PM


🖾 Handout	🖬 Portrait 🔰	Radar & Satellite	🗯 Radar (legacy)	🚭 Sky Video	N Station Map	🛆 Tides	9 Tropical (2)	🖗 Upper Air	
6	> F				All Sensors Cameras Astronomy © Fo © 2016 College Football Schedule <b>4</b> Near			eather Almanac	
		Clear (1% cloud Visibility 9.62 mile 62°F Low @ 2		C Sensor			Reading		
		82°F High @			linute Wind Gust		1.		
					nometer		0 п		
				and the second se	meter			137 in. Hg	
		2			meter Tendency		Ste 4 N	ady	
	Tweet					Condensation / Dew			
Key Details (updated 78 seconds ago)				Chara	Dewpoint			63.0 <del>*</del> F	
	Contraction of the			neal	Index			0 *F	
					ometer		92		
Wind	Calm with gusts	to 1			Gauge			0 n.	
		mph 🚯 Rainfall (	last 24 hour) (		Rate			0 in/hr	
Humidity		92% Last rain	Sep 17 2:1	2 PM	Soil Moisture (10 in.)		0 cb (Saturated Soil) 1 cb (Saturated Soil)		
maintaity		and the second sec		Soli Moisture (5 in.)					
Ozone .	273.52	2 DU Elevation	58	feet Soll	Temperature (10 in.)		74	0 F	

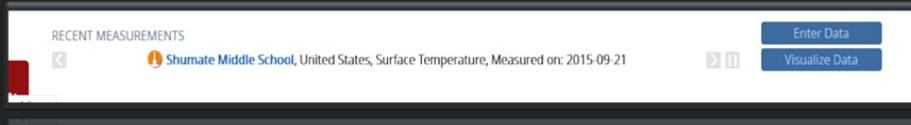


# **Gibraltar School District – Cloud Camera**

# **Our GLOBE Sites**

- This year we are going to start off with four GLOBE data sites. All of our sites are located on the north side of SMS.
- We are currently training the student trainers. Great approach!
- Each hour has their own clipboard to organize the data sheets.
- All of our sites are Bookmarks on the data entry page for easy access.





#### Mr. Bouwman



# GLOBE Site Launch - 2016 - 2017

## **GLOBE Goals**

<u>Graph Data from the Data Board</u> Students have Chromebooks... Use Google Spreadsheet! Discuss!

#### **#DataSMASH**

Combine GLOBE, CoCoRaHS, WeatherSTEM & Naturebytes

#### <u>Teach El Nino and La Nina</u> Discuss more during weather unit.

<u>Most Important</u> Create GLOBE Projects with our students!

